

De Montfort University City Campus and Charles Frears Campus

Getting to DMU

Information at a glance

Leicester taxi firms

ABC (24 hour service) T: (0116) 255 5111

Swift (24 hour service)

T: (0116) 262 8222

(Freephone available at Leicester Railway Station)

Approximate cost of single journey to DMU site from Leicester Railway Station

City Campus £5, Charles Frears Campus £4.50

Leicester bus information

Hospital Hopper

Oxford Street stop (near Leicester Royal Infirmary)

First Group Buses

No 70 from Belgrave Gate, stand H7. Approximate fare $\pounds 1.50$

National Rail Enquiries

T: 08457 484950

W: nationalrail.co.uk

Online information available from thetrainline.com or east.midlandstrains.co.uk

Bv foot

Approximate walking times from Leicester Railway Station to DMU Campuses

City Campus: 15 minutes

Charles Frears Campus: 20 minutes uphill

(not suitable for all visitors)

A46 Nottingham A15 A16 East Midlands Airport **LEICESTER** Charles Frears Campus City Campus À1 Birmingham A6 • Coventry A605 Northampton Bedford A45 A422 A421 A1(M) 20 miles ___ 20 km **LONDON**

To Leicester City Campus

By car

From Junction 21 of the M1, or the Leicester junction of the M69, take the A5460 to Leicester city centre. Follow this road for approximately four miles. Go straight through several sets of traffic lights, and after passing under a railway bridge turn right into Upperton Road, following signs to the universities and the Royal Infirmary. Take the first left at the roundabout into Western Boulevard. For Queens Building, Campus Centre and the Loading Bay (Goods Reception) take the first right into Mill Lane. For Trinity House, Portland Building, Hawthorn Building and Bosworth House take the second right into The Newarke.

From the north

Leave the M1 at Junction 22 and follow the A50 to Leicester (eight miles). When you reach the city centre turn right into Vaughan Way (A594).

Keep in the right-hand lane through the underpass. After 200 metres, follow the road to the left into Newarke Street and keeping in the right-hand lane, turn right into Welford Road. At the second set of traffic lights turn right into Carlton Street.

Almost immediately turn right again into Oxford Street, moving into left-hand lane. Take the next left into Bonners Lane, continuing into Mill Lane.

From the east

Take the A46 or A47 to Leicester and follow signs for the city centre.

Please note

There is no visitor car park at De Montfort University's City Campus. Please use the public car parks shown on the maps.

By train/bus

If you are arriving by train or bus, the City Campus is situated very near the city centre and is about a 15 minute walk from both the bus station and the train station.

Address

City Campus
De Montfort University
The Gateway
Leicester LE1 9BH

T: (0116) 255 1551 F: (0116) 255 0307

Postcodes for sat nav

Enquiry Centre - LE2 7BJ

Car park (advance booking only) - LE2 7DP

Car parking for Leicester City Campus

Please note there is no visitor car park on De Montfort University's City Campus. The nearest public car parks are listed below, and shown on the map opposite.

A. Newarke Street (Phoenix)

Multi-storey, operated by City Council Approx five min walk from Campus

Open Mon-Sat 6.30am-1am; Friday 6.30am-1.30am

Open some Sundays

Charges (pay on foot): from £1.40–£7.30

24 hours – varies with time of arrival. Blue badge holders free of charge.

Free cycle racks.

B. St Nicholas Circle

Multi-storey, operated by NCP Ltd Approx ten min walk from Campus Open 24 hours

Charges: from £3.10 for two hours

C. Welford Road

Multi-storey, operated by NCP Ltd Approx seven min walk from Campus Open 24 hours

Charges: from £3.10 for two hours

D. Highcross

Multi-storey, operated by Highcross Shopping Centre

Approx 15 min walk from Campus

Charges: from £2.20 + £1.00 per hour thereafter

E. Almond Road

Surface level, operated by Euro Car Parks Approx 15 min walk from Campus

Open 24 hours

Charges: from £0.50−£4.50 Sundays: free parking

F. Granby Halls

Surface level, operated by NCP Ltd Approx 15 min walk from Campus

Open 24 hours

Charges (pay and display): from £1-£10.

Park and ride

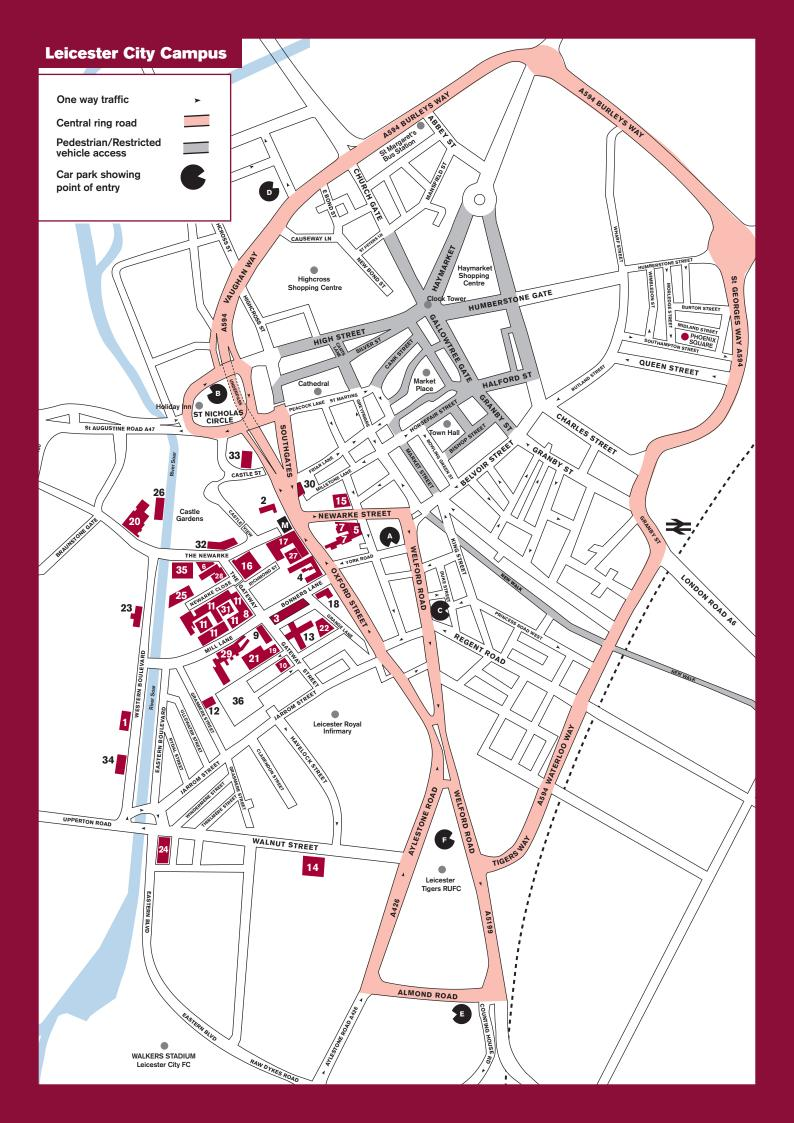
Quicksilver shuttle route between Meynells Gorse (off Hinckley Road, Leicester Forest East) and the Clock Tower. £1.60 single, £2.50 return and runs from 7am until 7pm, every 15 minutes.

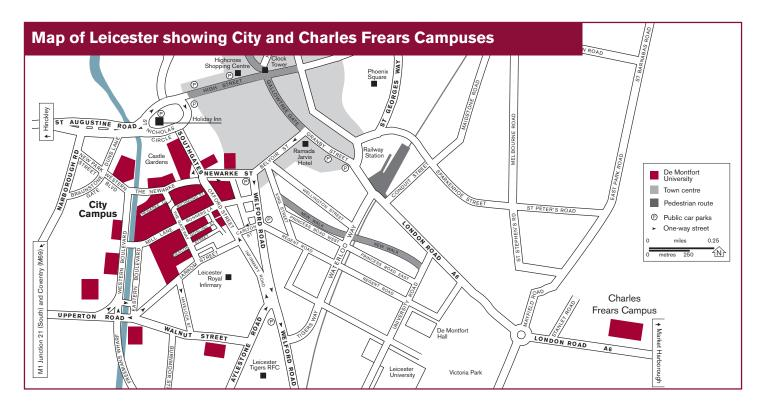
Prices correct at time of publication.

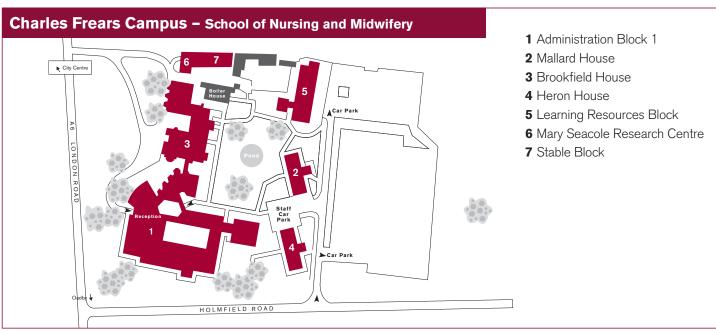
Leicester City Campus

- 1 Bede Hall (hall of residence)
- 2 Bosworth House
- 3 Campus Centre Building incorporating Students' Union
- 4 Clephan Building, Humanities
- 5 Crown Building
- 6 Chantry Building
- 7 Elfed Thomas Building
- 8 Enquiry Centre
- 9 Eric Wood Building
- 10 Estates Services Building including Security Office
- 11 Fletcher Building, Art & Design
- 12 Forensic Science Facility
- 13 Gateway House, Technology and Student Services Centre
- 14 Grange Court (hall of residence)
- 15 Grosvenor House (private hall of residence)
- 16 Hawthorn Building, Health & Life Sciences
- 17 Hugh Aston Building, Business & Law
- 18 Innovation Centre
- 19 IOCT (Institute of Creative Technologies)

- 20 John Sandford Sports Centre
- 21 Kimberlin Library
- 22 Kingfisher Court (private hall of residence)
- 23 Bede Island
- 24 Liberty Park (private hall of residence)
- 25 Newarke Point (private hall of residence)
- 26 New Wharf (hall of residence)
- 27 PACE Building (Performance Arts Centre for Excellence)
- 28 Portland Building
- 29 Queens Building, Technology
- 30 Southgate House
- 31 Student Health Centre
- 32 Trinity House
- 33 Victoria Hall (private hall of residence)
- 34 Waterway Gardens (hall of residence)
- 35 12 The Newarke, Academic Registry and Awards, Cashier, Educational Partnerships
- 36 Visitor car park (advance booking only)
- M The Magazine Gateway







To Charles Frears Campus

Charles Frears Campus is slightly out of the city centre, but still close to the train station. It is a 20 minute walk from the station.

If arriving by car, follow directions as for the City Campus, but once near the city centre head for the A6 south (London Road) towards Market Harborough.

The Campus is on London Road (A6), just south of Victoria Park Road and about a mile from the city centre. Access is via Holmfield Road (left off London Road). Car parking is available for visitors.

Address

Charles Frears Campus, De Montfort University 266 London Road, Leicester LE2 1RQ T: (0116) 201 3800

F: (0116) 201 3821

Postcode for sat nav Charles Frears Campus – LE2 1RQ

Where possible DMU publications can be supplied in alternative media. This includes via email (.pdf), CD-ROM and DVD-ROM.

You may request a large font size, audio or Braille version of any publication and where possible, this will be supplied for you. It may not be possible to supply all publications in full, due to size. On these occasions, you will be asked to request specific sections only.

DMU will make every effort to find an appropriate alternative format for all requests. For further information on how we can help, please contact The Enquiry Centre on 08459 45 46 47, dmu.ac.uk/enquiry or text phone +44 (0)116 257 7908.